

STATE OF NORTH CAROLINA DEPARTMENT OF TRANSPORTATION

ROY COOPER GOVERNOR JAMES H. TROGDON, III Secretary

October 1, 2019

Chatham County

Chatham County Board of Commissioners c/o Mr. Mike Dasher, Chair P.O. Box 1809 Pittsboro, NC 27312 mike.dasher@chathamnc.org

Subject:Addition - 0.62 miles Fieldstone Lane, 0.11 miles Clarence Lane, 0.10 Linda Lee
Circle, 0.10 Runa Court in the Fieldstone Subdivision, Plat Slide 2011- Pages 64, 65,
66, Slide 2012- Pages 197, 198, 199, Slide 2017-Pages176, 177, 178, 179, and Slide
2018-Page 324.

Dear Sirs and Madams:

This is to request appropriate resolution for the addition of the above-mentioned streets in the Fieldstone Subdivision. Please find attached a street summary, plats, and maps showing the location of these streets. This office has investigated the subject streets and found them to meet minimum requirements for addition.

If you would forward the resolution directly to this office, I will attach it with other necessary documents and forward it through proper channels for addition to the State System.

Sincerely, DocuSigned by: Matthuw kitchen, P.E. District Engineer

MWK/mpp

Attachments

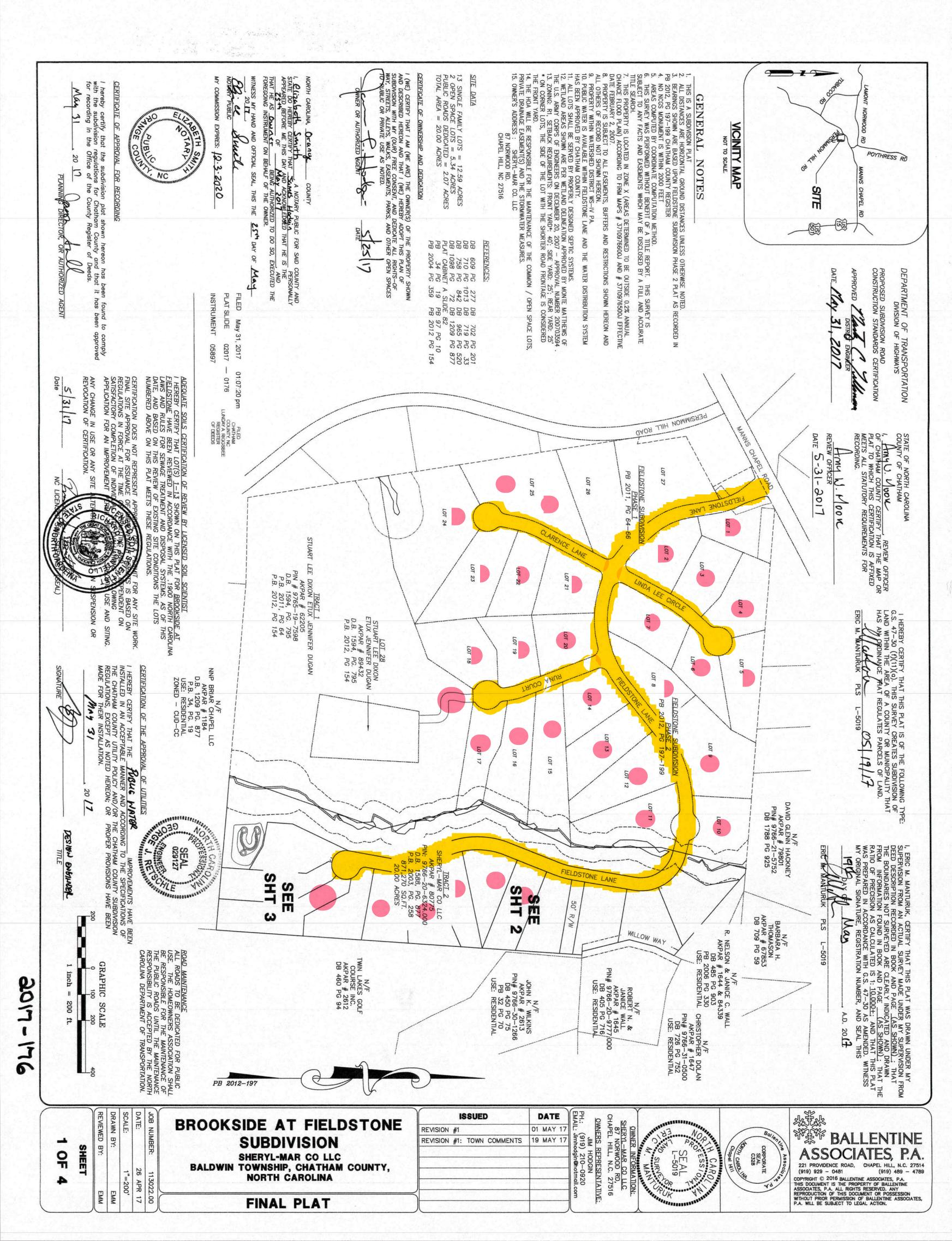
cc: Lisa Mathis, Board Member

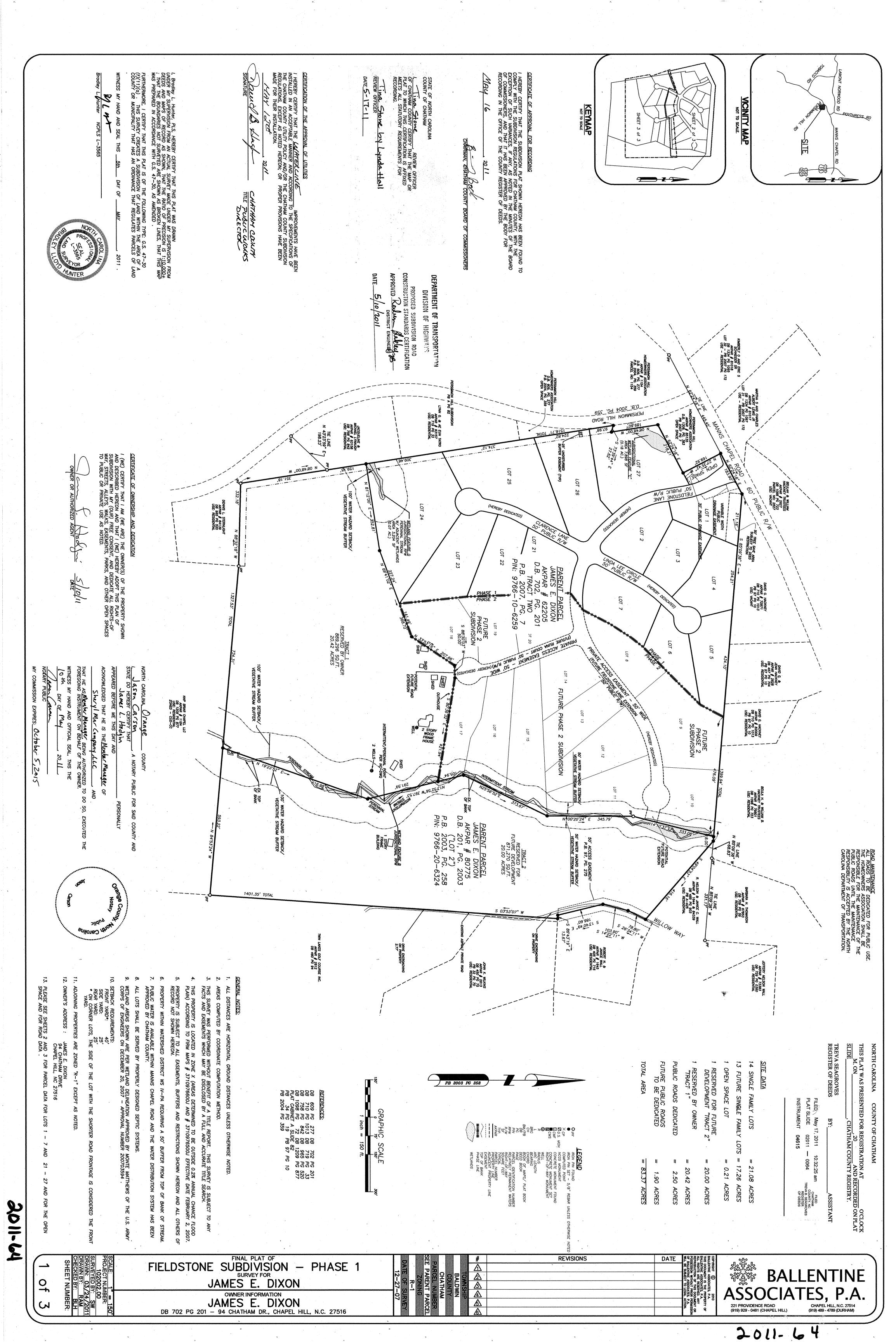
Brandon Jones, P.E., Division Engineer

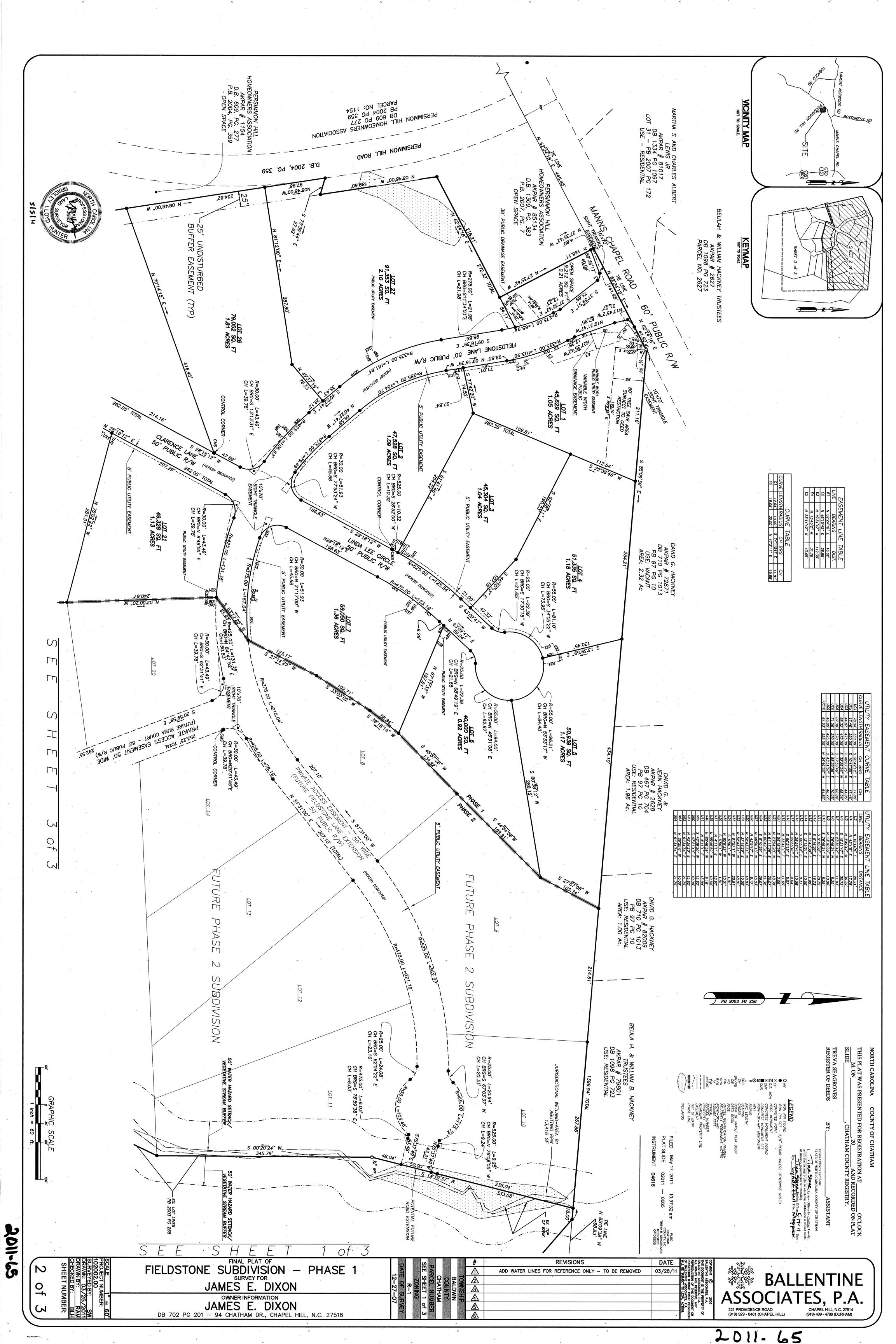
Justin Bullock, P.E., Chatham County Maintenance Engineer Lindsay Ray, Clerk to the Chatham County Board of Commissioners lindsay.ray@chathamnc.org File

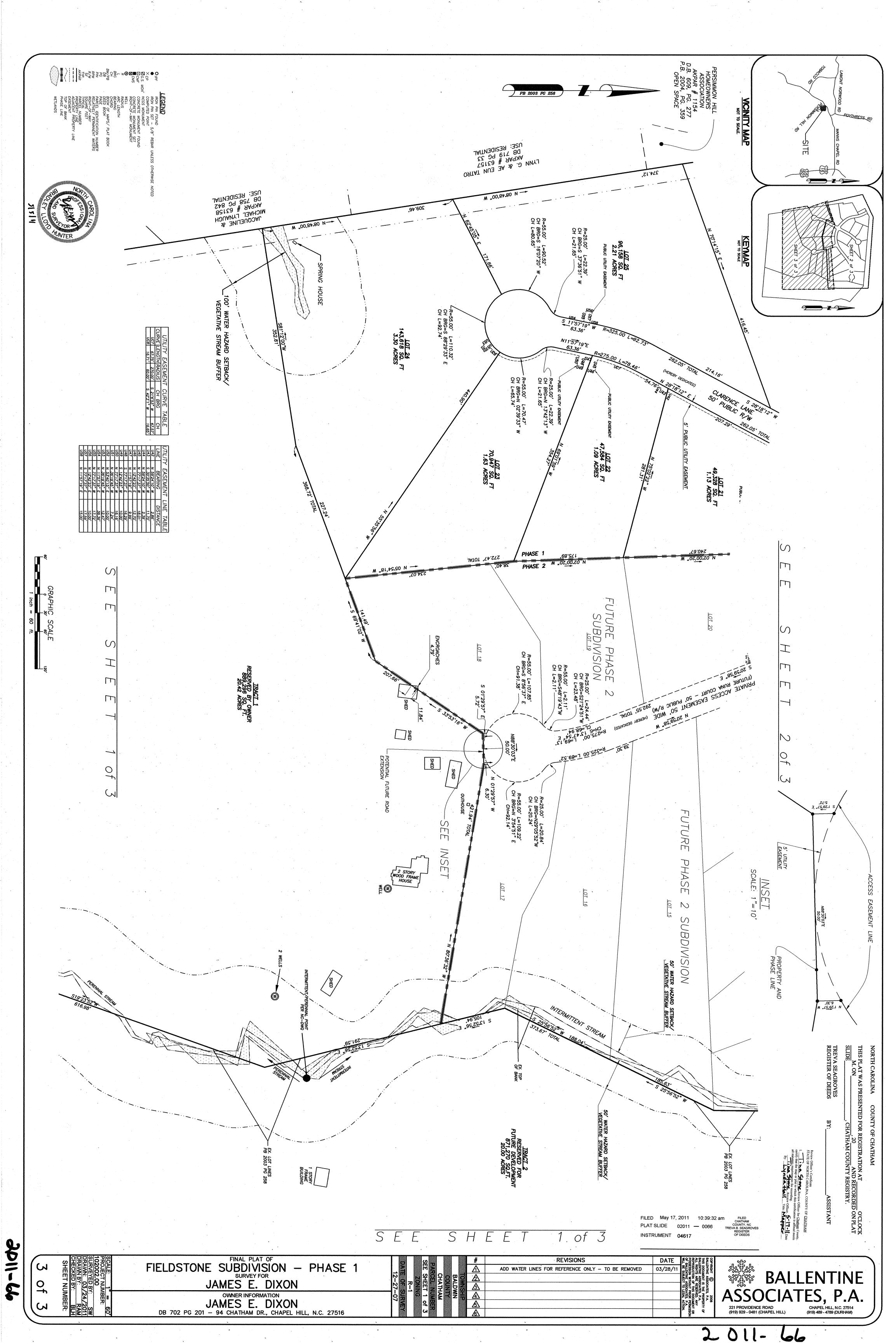
Mailing Address: NC DEPARTMENT OF TRANSPORTATION DIVISION 8, DISTRICT 1 POST OFFICE BOX 1164 ASHEBORO, NC 27204 Telephone: (336) 318-4000 Fax: (336) 318-4573 Customer Service: 1-877-368-4968 Location: 300 DOT DRIVE ASHEBORO, NC 27204

Website: www.ncdot.gov

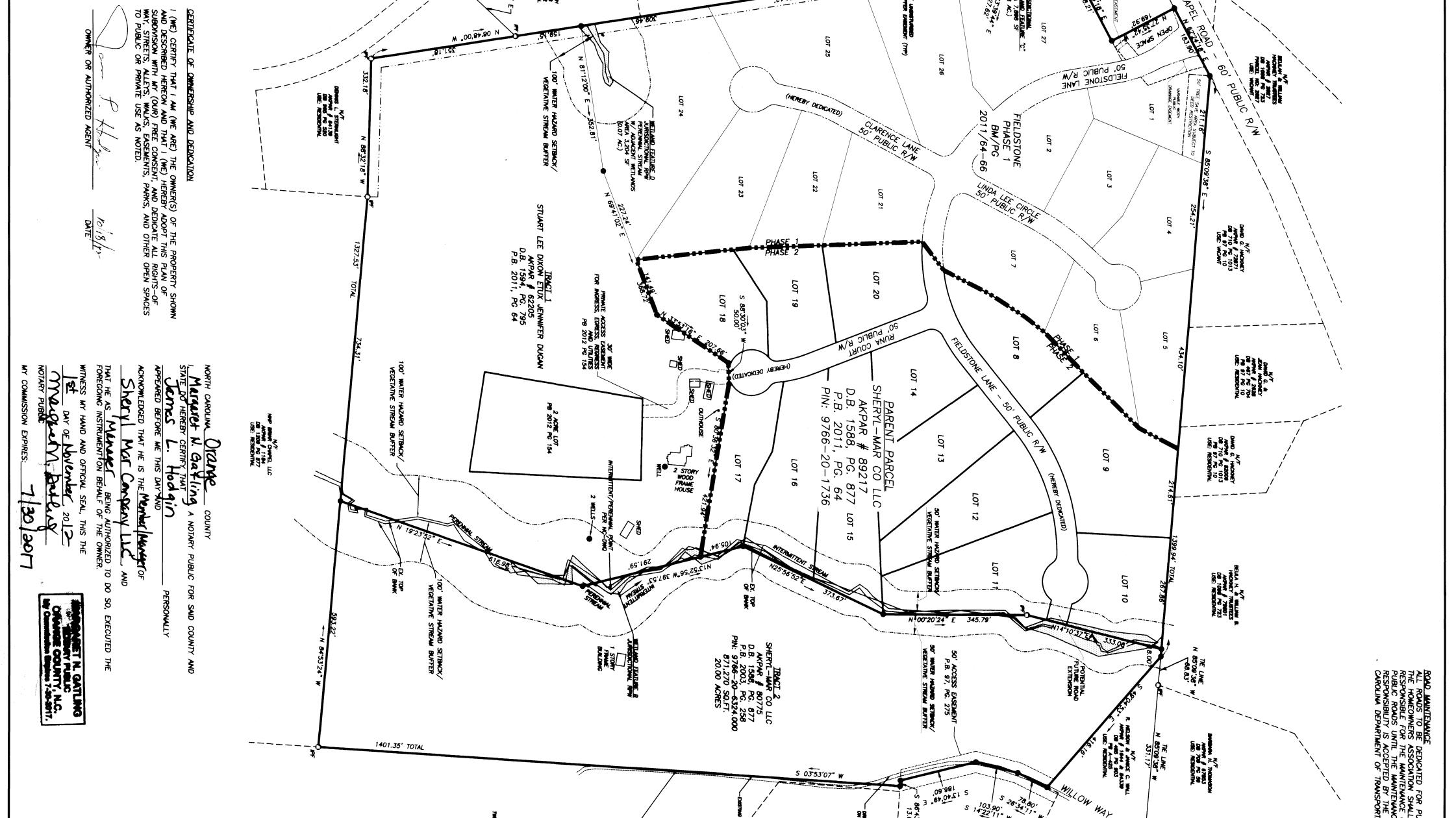






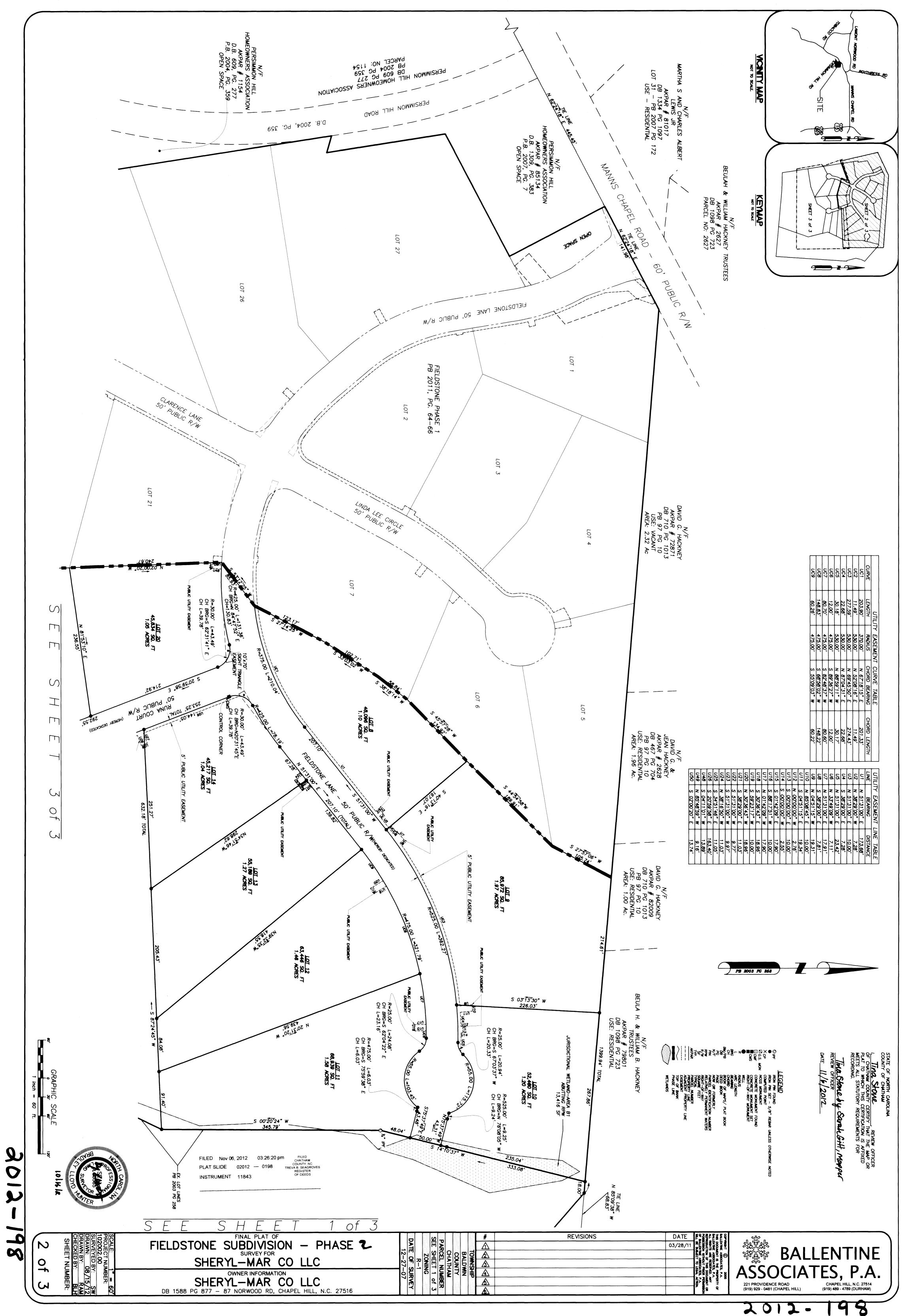



I. Brodiey L. Hunter, PLS, HEREBY CERTIFY THAT THIS PLAT WAS DRAWN WHOER WY SUPERVISION FROM AN CTURK SURVEY HAVE UNDER WY SUPERVISION FROM THAT SUPERVISION FROM AN COURSE RAVE SUBJECT AND SURVEY FOR SHOWING THE RECISION IS 1:10.000 WAS PREPARED IN ACCORDANCE WITH G.S. 47-30, AS MENOED . FURTHERMORE, I CERTIFY THAT THIS PLAT IS OF THE FOLLOWING THE: G.S. 47-30, COUNTY OR MUNICIPALITY THAT THIS PLAT IS OF THE FOLLOWING THE: G.S. 47-30, COUNTY OR MUNICIPALITY THAT HIS AN ORDINANCE THAT RECULATES PARCELS OF LAND MUNICIPALITY THAT HIS AN ORDINANCE THAT RECULATES PARCELS OF LAND MUNICIPALITY THAT HIS AN ORDINANCE THAT RECULATES PARCELS OF LAND MUNICIPALITY THAT HIS AN ORDINANCE THAT RECULATES PARCELS OF LONG MUNICIPALITY THAT HIS AN ORDINANCE THAT RECULATES PARCELS OF LONG MUNICIPALITY THAT HIS AN ORDINANCE THAT RECULATES PARCELS OF LONG MUNICIPALITY THAT HIS AN ORDINANCE THAT RECULATES PARCELS OF LONG MUNICIPALITY THAT HIS AN ORDINANCE THAT RECULATES PARCELS OF LONG MUNICIPALITY THAT HIS AN ORDINANCE THAT RECULATES PARCELS OF LONG MUNICIPALITY THAT HIS AN ORDINANCE THAT RECULATES PARCELS OF LONG MUNICIPALITY THAT HIS AN ORDINANCE THAT RECULATES PARCELS OF LONG MUNICIPALITY THAT HIS LOND OF OCTOBER 2012. MUNICIPALITY THAT HIS LOND	CERTIFICATION OF THE APPROVA OF UTILITIES I HEREBY CERTIFY THAT THE WAY AND ACCORDING TO THE SPECIFICATIONS OF THE CHATHWA COUNTY UTILITY POLICY AND/OR THE CHATHWA COUNTY SUBDIVISION REGULATIONS, EXCEPT AS NOTED HEREON; OR PROPER PROVISIONS HAVE BEEN MORE FOR THEIR INSTALLATION. MALANDAR 2012 ALLA MALANDAR MALANDAR MILL UHLLL, Dirdon MILL UHLLL, Dirdon	STATE OF NORTH CAROLING COUNTY OF CHATHWAN In <u>TIMA Shore</u> REVIEW OFFICER OF CHATHWAN COUNTY CERTIFICATION IS AFFIXED FOR THANH THE WAY OFFICER MEETS ALL STATUTORY REQUIREMENTS FOR RECORDING. TIMA Store by Sorah State Affixed REVIEW OFFICER MTE 11/6/2012	CERTIFICATE OF APPROVAL FOR RECORDUCE I HEREBY CERTIFY THAT THE SUBDIVISION PLAT SHOWN HEREON HAS BEEN FOUN COMPLY WITH THE SUBDIVISION REGULATIONS FOR CHATHM. COUNTY, WITH THE EXCEPTION OF SUCH WARWICES, IF ANY, AS MOTED IN THE MINUTES OF THE BODY FOR RECORDING IN THE OFFICE OF THE COUNTY REGISTER OF DEEDS. IO - IS	Normal and the second s
THINK TER IS BOULT		EPARTMENT OF TRANSPORTATION DWISION OF HIGHWAYS PROPOSED SUBDIVISION ROAD DISTRUCTION STANDARDS CERTIFICATION DISTRICT ENGINEER JT C DISTRICT ENGINEER JT C		
7₹8≶∑ 19		LIME C & KE BU MAND	2172C	

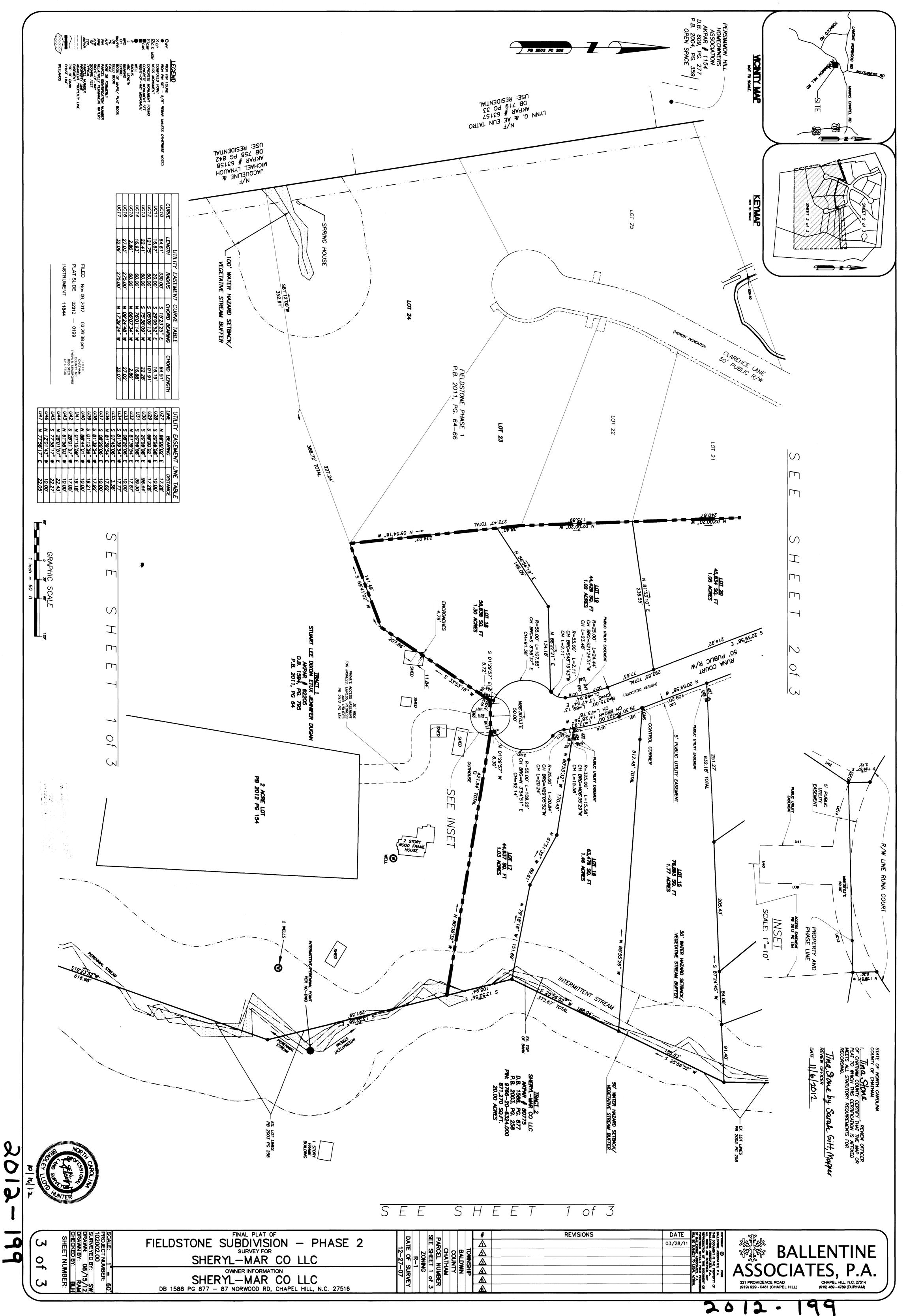


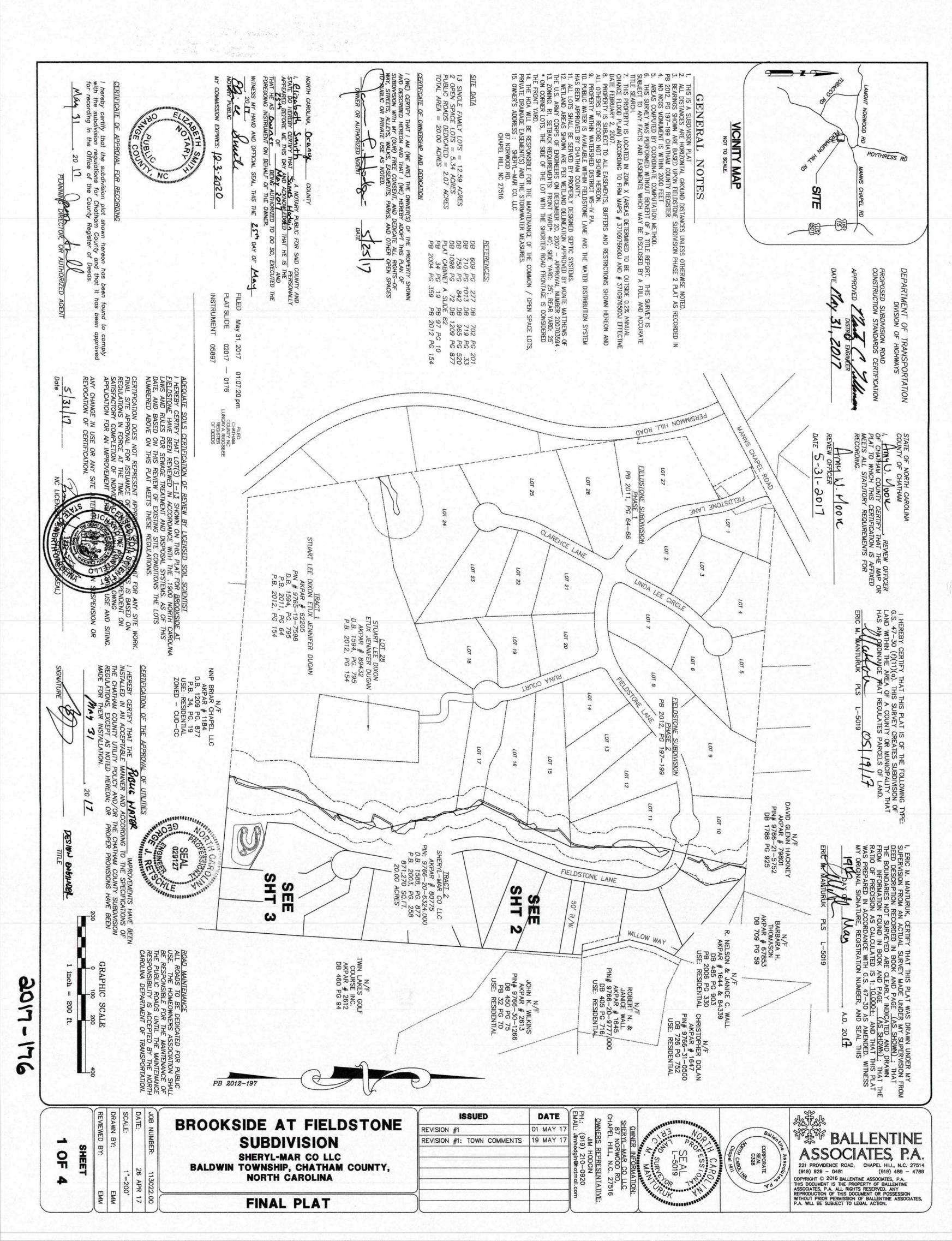
13. PLEASE SEE SHEETS 2	IN LINES OF COMPERATIONS CENERAL NOTES: SERVERAL NOTES: 1. ALL DISTANCES ARE HO 2. AREAS COMPUTED BY C 3. THIS SURVEY WAS PERF FACTS AND EASEMENTS 4. THIS PROPERTY IS LOOD 5. PROPERTY IS SUBJECT 5. PROPERTY IS SUBJECT 6. PROPERTY IS SUBJECT 7. PUBLIC WATER IS ANNU- 7. PUBLIC WATER IS AND AREAS AND AREAS AND AREAS IS SHE			On Hugh
AND 3 FOR PARCEL DATA FOR LOTS 8 - 20 /	REFERENCES: DB 609 PG 277 DD DB 710 PG 1013 DD DB 758 PG 842 DD PLAT CABINET A SLIDE PLAT CABINET A SLIDE PB 2004 PG 359 PB SCLOSED BY A FULL AND AREAS DETERMINED TO BB 0976600U AND \$ 371097. S. BUFFERS AND RESTRIC: S. BUFFERS AND RESTRIC: S. BUFFERS AND RESTRIC: S. CHAPEL ROAD AND \$ 371097. S. CHAPEL ROAD AND THE IS CHAPEL ROAD AND THE IS CHAPEL ROAD AND THE LOT WITH THE SHORTER F LOT WITH THE SHORTER F	1 inch = 150 ft.		SITE DATA 13 SINGLE FAMILY LOTS PUBLIC ROADS DEDICATED TOTAL AREA
AND FOR ROAD DATA .	FRONTAGE IS CONSIDERED THE U.S. ARMY		LEGEND IROW PW FOUND IROW PW SET - 5/8" REBAR UNLESS OTHERWISE NOTED COMPUTED PONT NCGS MONUMENT CONCRETE MONUMENT FOUND CONCRETE MONUMENT FOUND RELATION FORMERLY PAGE DECOM PAGE INSPIRIT/ INSPIRE RELATINELY PERMANENT WATERS RELATINELY PERMANENT PERMANE	= 17.26 ACRES = 1.90 ACRES = 19.16 ACRES
1 of 3	SHEET NUMBER OF FINAL PLAT OF FINAL PLAT OF FIELDSTONE SUBDIVISION - PHASE 2 SURVEY FOR OWNER INFORMATION SHERYL-MAR CO LLC OWNER INFORMATION SHERYL-MAR CO LLC DB 1588 PG 877 - 87 NORWOOD RD, CHAPEL HILL, N.C. 27516	# A IDWNSHIP BALDWN BALDWN COUNTY CHATHAM PARCEL NUMBER R-1 DATE OF SURVEY 12-27-07	REVISIONS	DATE HUNDER AND
				2012.197

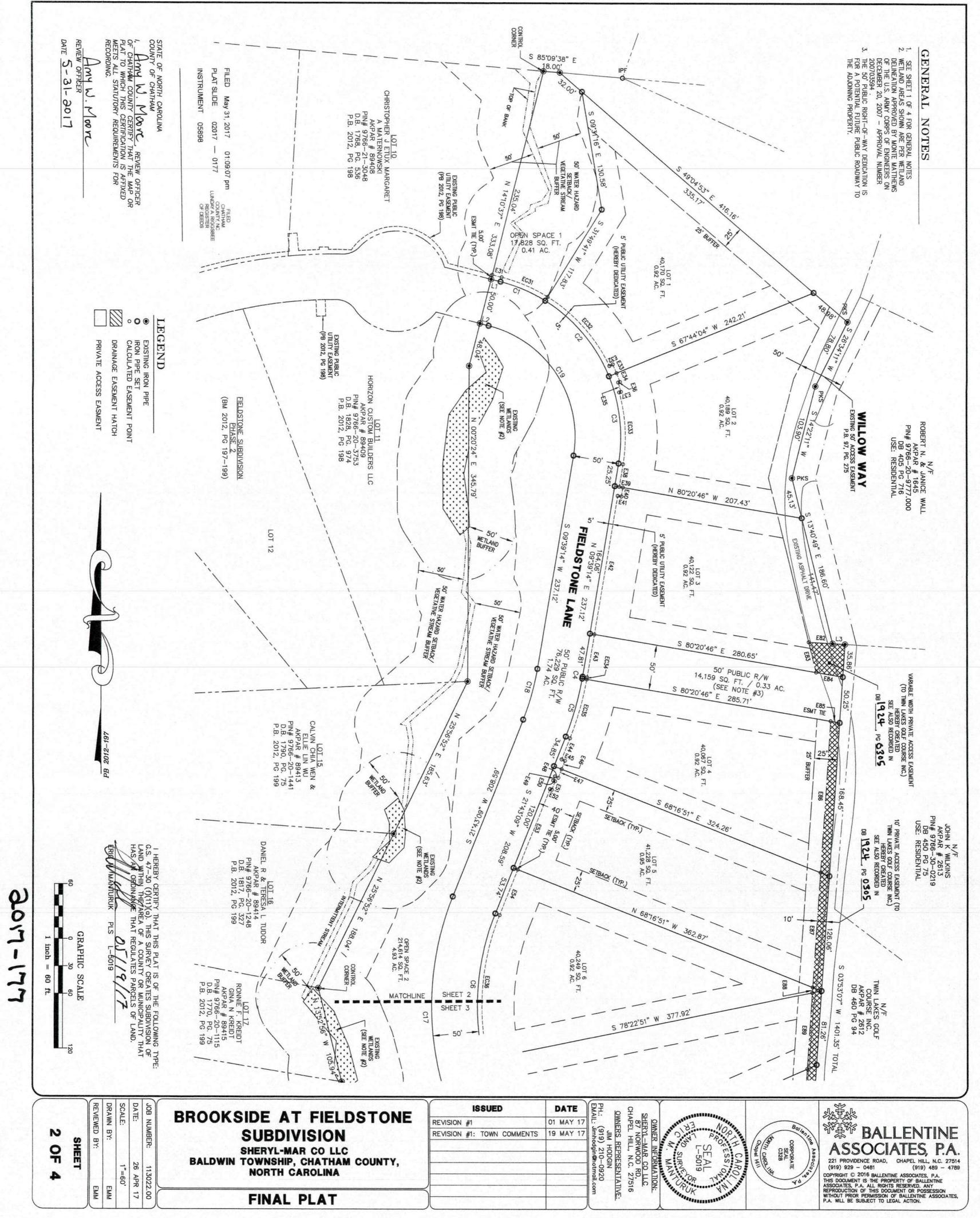
- 4106 47

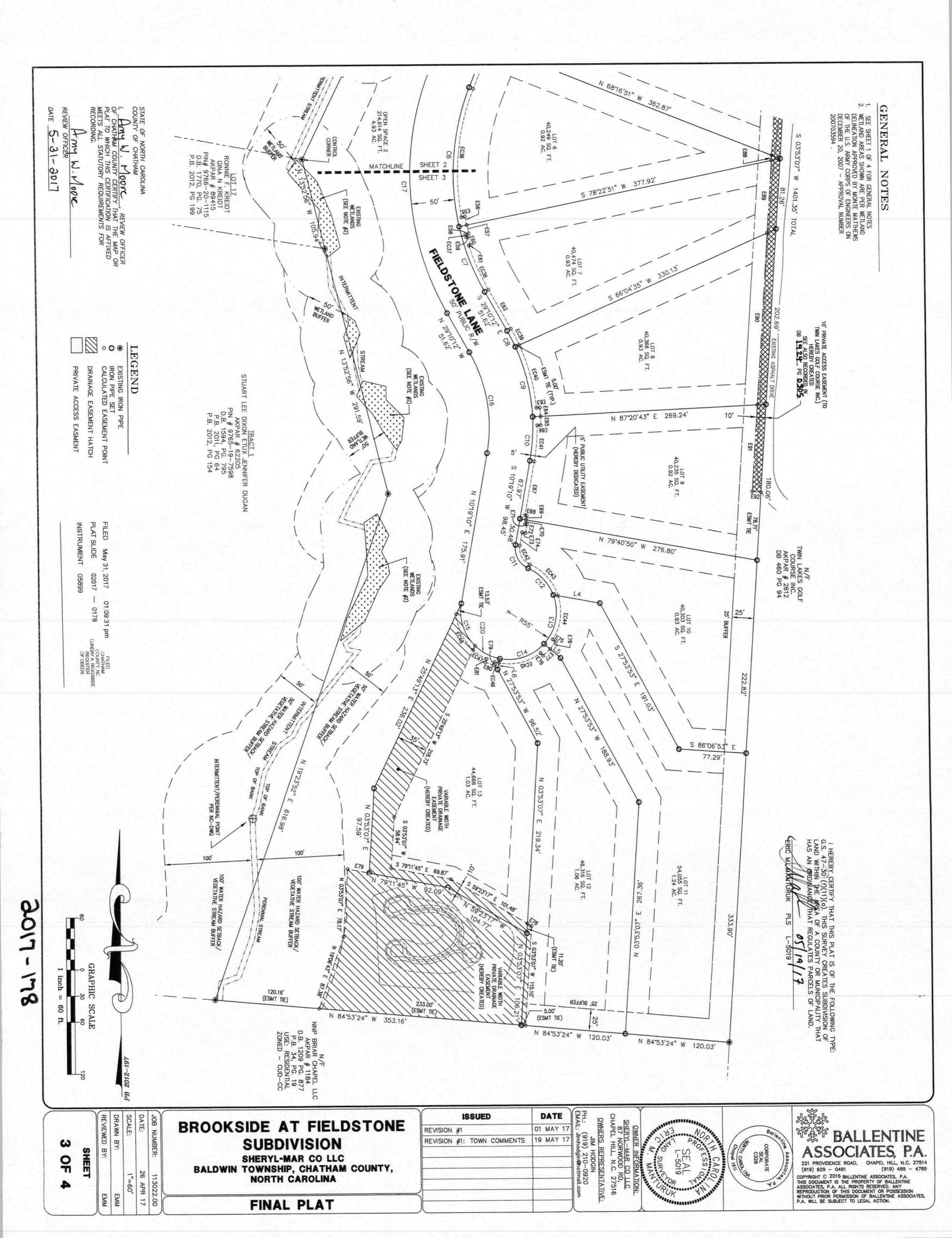








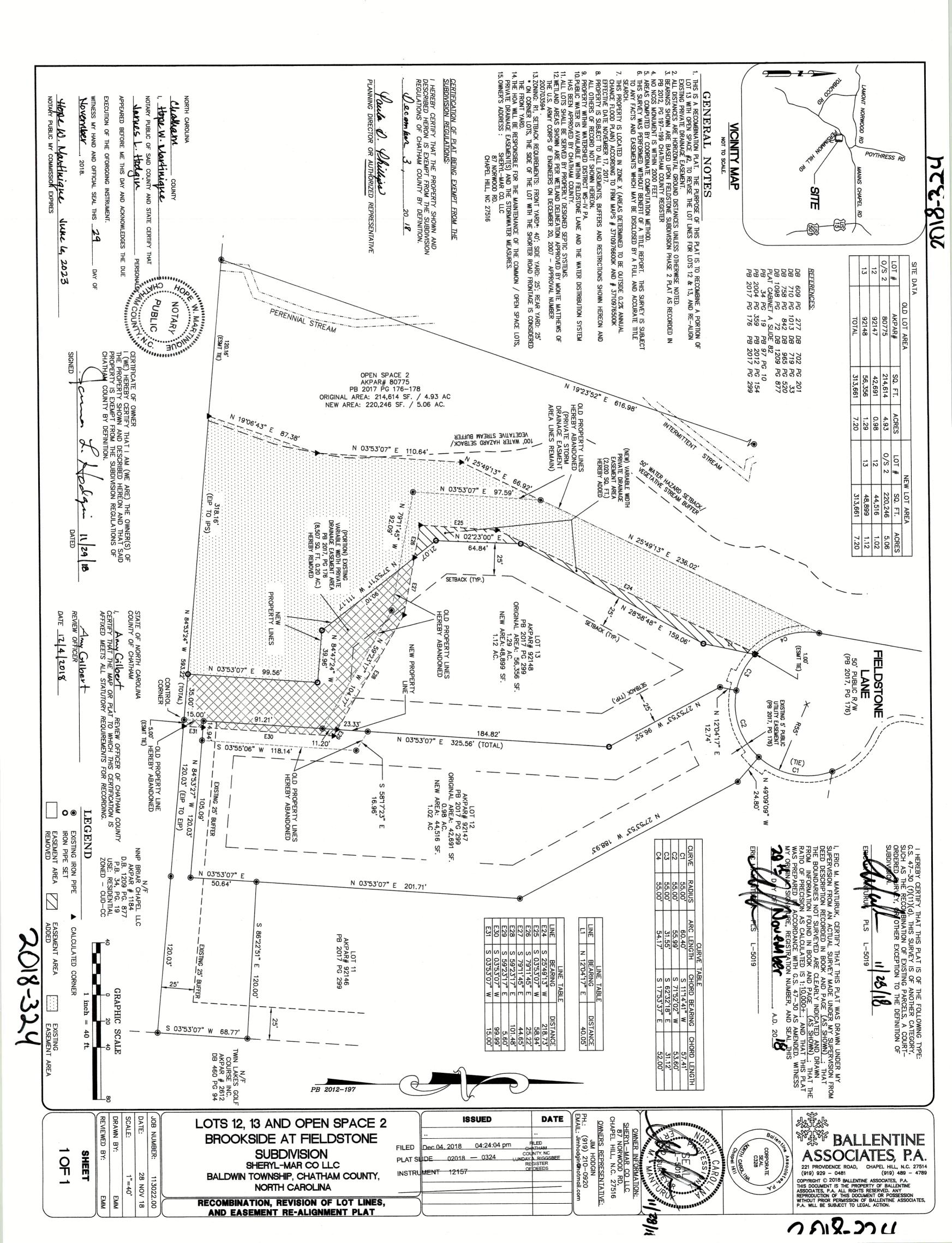




STATE OF N	1. SEE SHEET 1 OF
ORTH CAROLINA CHATHAM	SEE SHEET 1 OF 4 FOR GENERAL NOTES
	OTES
$ \begin{array}{c c c c c c c c c c c c c c c c c c c $	
	STATE OF WORTH CAROUN COURT OF CHAITMAN

EC36 EC37 EC38 EC39 EC40 EC41 EC42 EC42 EC44 EC44 EC44 EC44 EC46 EC47 EC48	CURVE EC31 EC32 EC33 EC34 EC35	CURVE C1 C1 C2 C2 C2 C2 C2 C2 C2 C2 C2 C2 C2 C2 C2
270. 270. 230. 230. 230. 60.0 60.0 60.0 60.0 60.0 60.0	RADI 180.0 180.0 180.0 330.0	RAD 175. 175. 325. 325. 275. 275. 275. 225. 225. 225. 225. 2

Image: And	EASEMENT ARC LENGTH 0.00' 54.87' 0.00' 102.69' 0.00' 79.47' 0.00' 21.19' 0.00' 21.06' 0.00' 21.06' 0.00' 55.69' 0.00' 21.06' 0.00' 55.09' 0.00' 55.09' 0.00' 55.09' 0.00' 51.03' 0.00' 51.03' 0.00' 41.97' 0.00' 51.83' 0.00' 41.97' 0.00' 46.58'	CUR ADIUS ARC LENGT 75.00' 53.35' 75.00' 109.70' 75.00' 97.44' 25.00' 21.19' 25.00' 80.85' 25.00' 32.95' 5.00' 50.95' 5.00' 50.95' 5.00' 53.19' 5.00' 53.19' 5.00' 53.18' 75.00' 120.61' 5.00' 288.66' 57.91' 32.52' 5.00' 32.95' 5.00' 53.18' 5.00' 120.61' 288.66' 57.91' 32.52' 32.53'	
	CURVE TABLE CHORD BEARING S 66'53'50" E S 02'58'25" E S 02'58'25" E S 05'45'22" W S 14'49'45" E S 14'49'45" E S 14'49'45" E S 14'49'45" E S 14'49'45" E S 05'45'25" E S 05'45'25" E S 07'47'19" W N 55'36'02" W N 24'29'01" W		
REVISION #1 01 MAY 17		ERIC M. MANTURUK PLS L-5019	I HEREBY CERTIFY THAT THIS PLAT IS OF TH G.S. 47-30 (f)(11)(a). THIS SURVEY CREATES LAND WITHIN THE AREA OF A COUNTY OR MU HAS AN ORDINANCE THAT REGULATES PARCE
A SUBDIVISION O BERYL-MAR CO LLC SHERYL-MAR CO LLC SHERYL-MAR CO LLC BALDWIN TOWNSHIP, CHATHAM COUNTY, NORTH CAROLINA NORTH CAROLINA MAX 17 NORTH CAROLINA MAX 17		ISSUED DATE 1 #1 01 MAY 17 1 #1: TOWNERS REPRESS JUM HODGING MATE MATE	HE FOLLOWING TYPE: S SUBDIVISION OF LIS OF LAND. BALLENTINE BALLENTINE



STREET SUMMARY

Fieldstone Subdivision

Fieldstone Lane

From the centerline intersection of SR 1532 Mann's Chapel Rd. to dead end at culde-sac on Fieldstone Lane.

3273 Ft. (0.62 mile)50 Ft. Right-of-way45 Ft. Ditch to Ditch20 Ft. Asphalt Surface15 Occupied Homes

Clarence Lane

From the centerline intersection of Fieldstone Lane to cul-de-sac on Clarence Lane.

580 Ft. (0.11 mile)50 Ft. Right-of-way45 Ft. Ditch to Ditch20 Ft. Asphalt Surface6 Occupied Homes

Linda Lee Circle

From the centerline intersection of Fieldstone Lane to cul-de-sac on Linda Lee Circle.

528 Ft. (0.10 mile)50 Ft. Right-of-way45 Ft. Ditch to Ditch20 Ft. Asphalt Surface6 Occupied Homes

STREET SUMMARY

Runa Court

From the centerline intersection of Fieldstone Lane to cul-de-sac on Runa Court.

528 Ft. (0.10 mile)50 Ft. Right-of-way45 Ft. Ditch to Ditch20 Ft. Asphalt Surface8 Occupied Homes

